

ATTACHMENT 2 - COURSE DIAGRAMS for Keelboats and Multihulls



Practice Race: Sunday 3rd December

All competitors are invited to participate in a non-scoring practice race to be conducted in the area off Kata Beach.

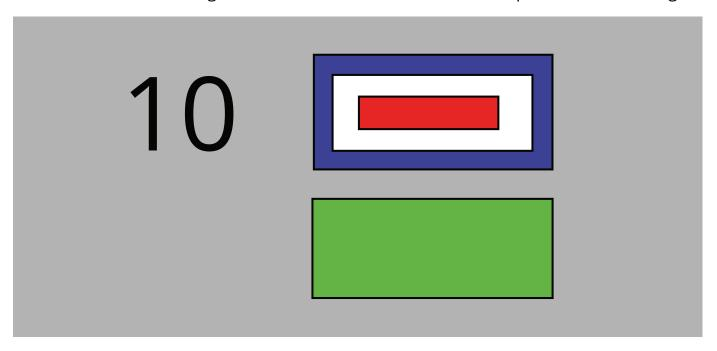
The first warning signal will be at 13.00 hrs.

Race Committee
Posted 16:00 27/11/2023

Essential Information

Sailing Instruction 9.7 - Change of direction for rounding of 1st Mark. Courses (1-18 inclusive and 31 - 43 inclusive)

If Flag W is displayed with the course number board, The direction of rounding the "FIRST" mark in the course description shall be changed.



The Rounding Direction will be indicated by the Coloured Board displayed below the flag W

If a RED flag is displayed below flag W, then the first mark of the course shall be rounded to PORT

If a GREEN flag is displayed below flag W, then the first mark of the course shall be rounded to STARBOARD

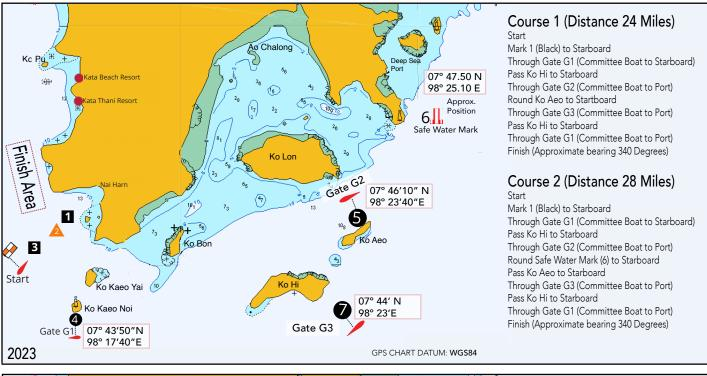
If Flag "W" is not displayed with the course number, the first mark of the course after the start shall be rounded as listed in the course description in attachement 2.

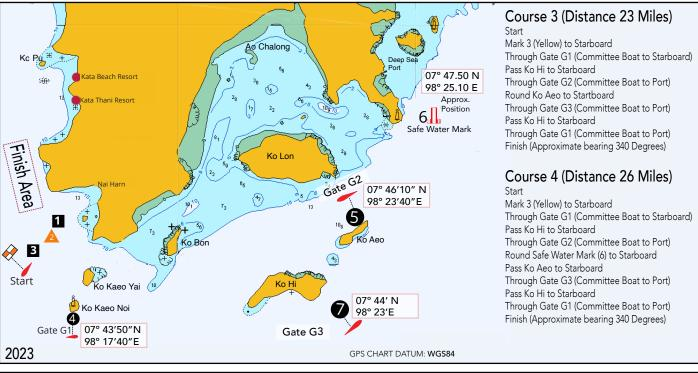
Koh Bon Submerged Rocks

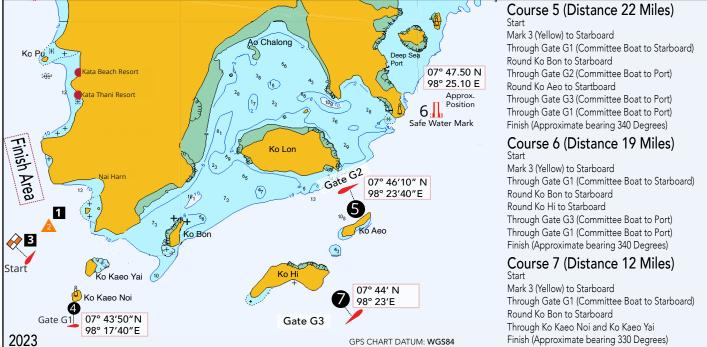
Competitors should be aware of unmarked submerged rocks on the west coast of Koh Bon.

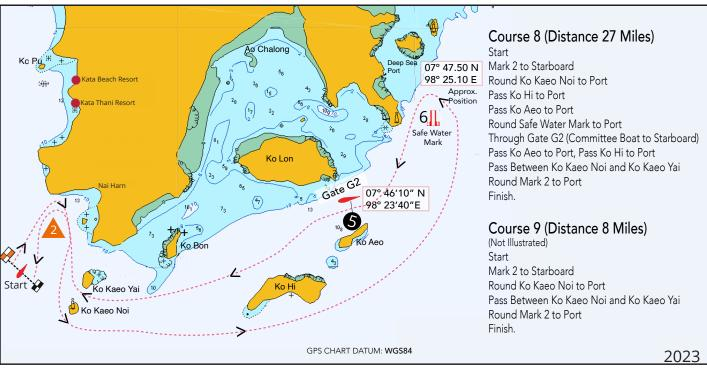
Two recently reported GPS positions are:

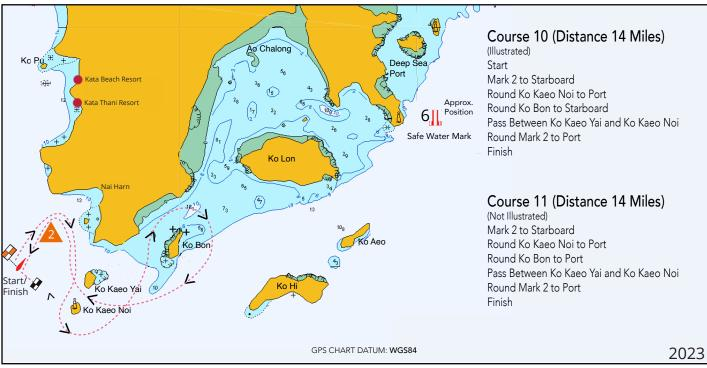
07'45.599 N 07'45.520 N 98'19.783 E 98'19.714 E

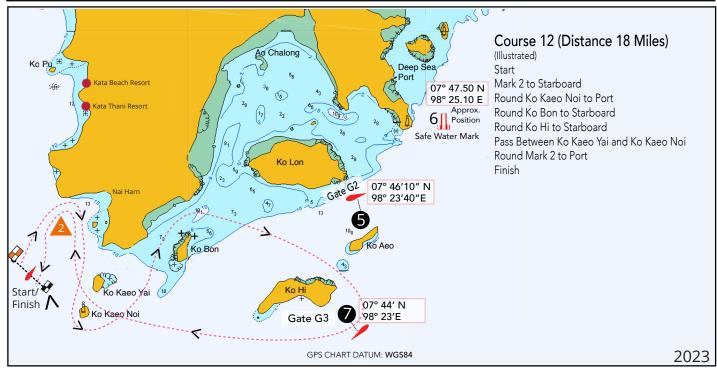


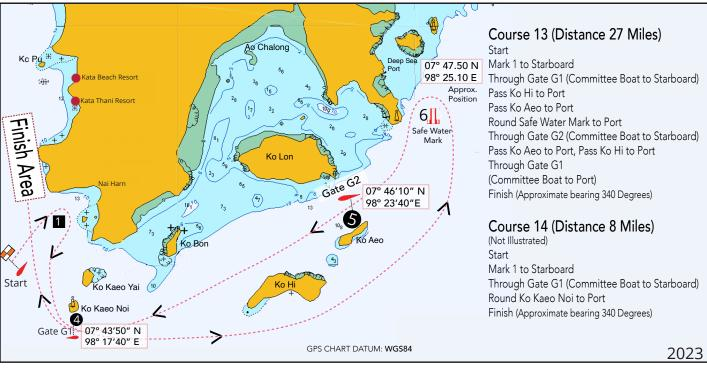


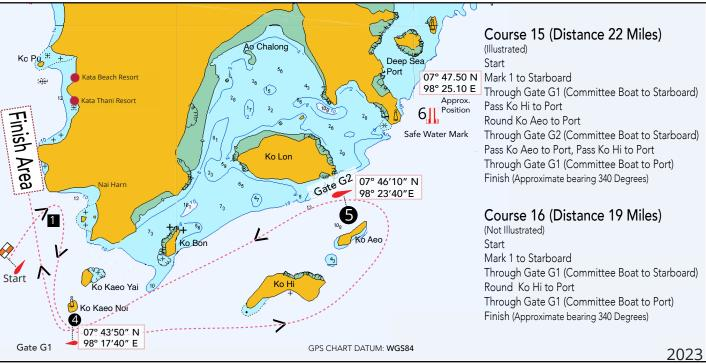


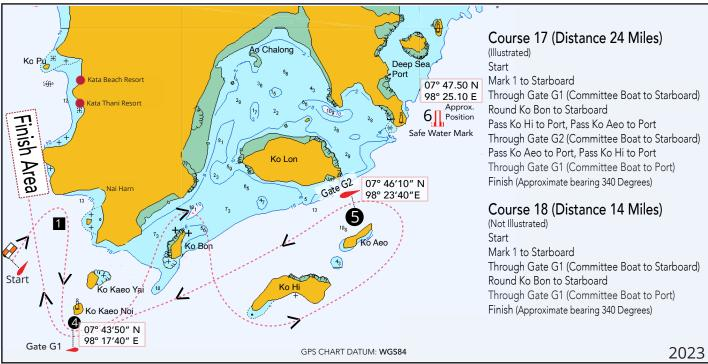


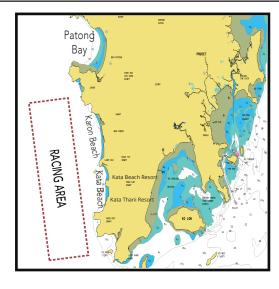
















Distance to Mark 1 Approx 5 NM

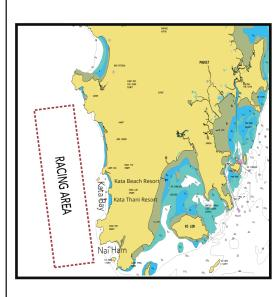
Courses 19 -20 (Coastal)

All marks rounded to port

- 19. Start 1 6 Finish (12 Miles)
- 20. Start 1 6 1 6 Finish (16 Miles)



The race committee will endevor to lay Mark 6 approximately 2 miles downwind from Mark 1 2023



Courses 21 - 24 (Windward/Leeward and Geometric)

All marks rounded to port

21. Start - 1 - 4 - 3 - 1 - Finish 22. Start - 1 - 3 - 1 - 4 - 3 - 1 - Finish

23. Start - 2 - 4 - Finish

24. Start - 2 - 4 - 3 - 2 - Finish



WIND



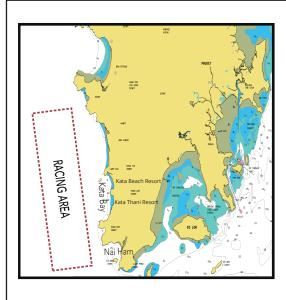
If the letter G is displayed with any course description this will denote that a gate 3s, 3p will replace Mark 3.



The race committee will endevor to lay Mark 4 at 60° from the Windward Mark

2023

WIND



Courses 25 - 30 (Windward/Leeward)

All marks rounded to port

25. Start - 1 - 3 - 1 - Finish

26. Start - 1 - 3 - 1 - 3 - 1 - Finish

27. Start - 1 - 1s - 3 - 1 - 1s - Finish

28. Start - 1 -1s - 3 - 1 - 1s - 3 - 1 - 1s - Finish

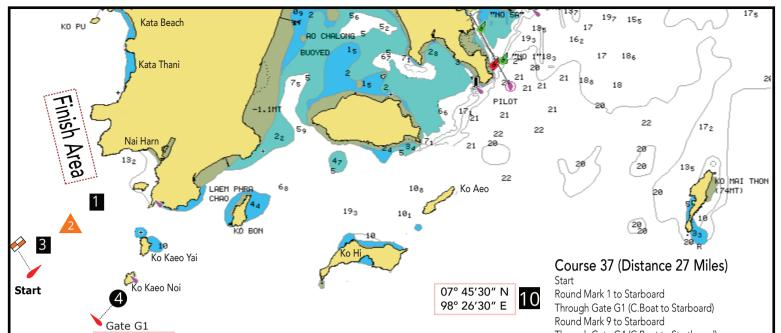
29. Start - 2 - 3 - 2 Finish

30. Start - 2 - 3 - 2 - 5 - 2 - Finish



If the letter G is displayed with any course description this will denote that a gate 3s, 3p will replace Mark 3.





The Andaman Sea Race Courses (31 - 43)

07° 43′50" N

98° 17'40" E

GPS CHART DATUM: WGS84

Course 31 (Distance 28 Miles)

Start

Round Mark 1 to Starboard

Through Gate G1 (Committee Boat to Starboard) Through Gate G4 (Committee Boat to Starboard) Round Mark 9 to Port

Through Gate G1 (Committee Boat to Port) Finish

Course 32 (Distance 32 Miles)

Round Mark 1 to Starboard Through Gate G4 (Committee Boat to Starboard) and Round Gate Buoy 8 to Port Round Ko Hi to Port Through Gate G1 (Committee Boat to Port)

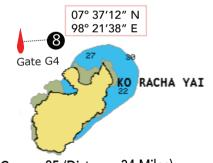
Course 33 (Distance 25 Miles)

Round Mark 2 to Starboard Through Gate G4 (C.Boat to Starboard) and Round Gate Buoy 8 to Port Through Gate G1 (C.Boat to Port) Finish

Course 34 (Distance 32 Miles)

Round Mark 1 to Starboard Through Gate G1 (C.Boat to Starboard) Through Gate G4 (C.Boat to Starboard) and Round Gate Buoy 8 to Port Round Ko Hi to Port Through Gate G1 (C.Boat to Port) Finish





Course 35 (Distance 34 Miles)

Round Mark 1 to Starboard Through Gate G4 (C.Boat to Starboard) and Round Gate Buoy 8 to Port Round Ko Aeo to Port Pass Ko Hi to Port Through Gate G1 (C.Boat to Port) Finish

Course 36 (Distance 34 Miles)

Round Mark 1 to Starboard Through Gate G1 (C.Boat to Starboard) Pass Ko Hi to Starboard Round Ko Aeo to Starboard Round Mark 10 to Starboard Through Gate G4 (C.Boat to Starboard) Through Gate G1(C.Boat to Port) Finish

Round Mark 9 to Starboard Through Gate G4 (C.Boat to Startboard) Through Gate G1 (C.Boat to Port)

Course 38 (Distance 31 Miles)

Round Mark 1 to Starboard Through Gate G1 (Committee Boat to Starboard) Round Ko Hi to Starboard Round Mark 10 to Starboard Through Gate G4 (Committee Boat to Starboard) Through Gate G1 (Committee Boat to Port)

Course 39 (Distance 39 Miles)

Start

Round Mark 1 to Starboard Through Gate G1 (Committee Boat to Starboard) Round Ko Mai Thon to Starboard Through Gate G4 (Committee Boat to Startboard)

Through Gate G1 (Committee Boat to Port)

Course 40 (Distance 25 Miles)

Start

Round Mark 1 to Starboard Through Gate G1 (C.Boat to Starboard) Round Ko Hi to Starboard Round Mark 9 to Starboard Through Gate G1 (Committee Boat to Port)

Course 41 (Distance 32 Miles)

Start

Round Mark 1 to Starboard Pass Ko Kaeo Noi to Port Round Ko Mai Thon to Port Pass between Ko Kaeo Noi and Ko Kaeo Yai

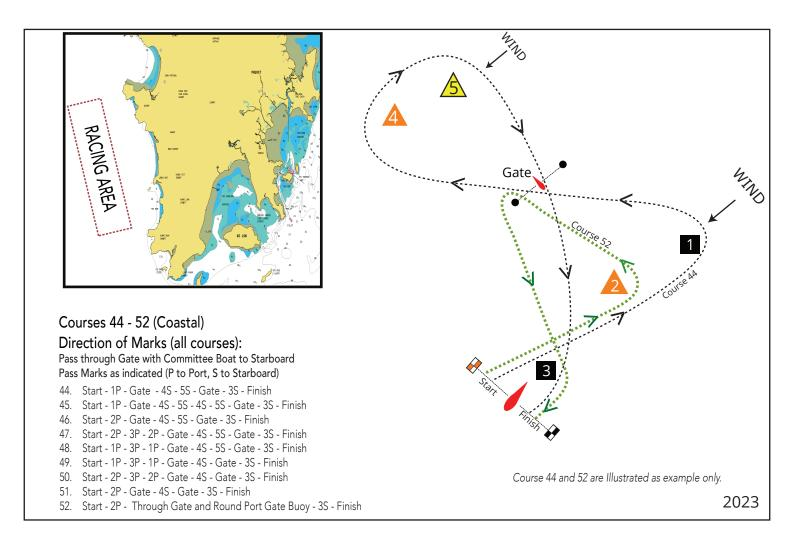
Course 42 (Distance 32 Miles)

Round Mark 1 to Starboard Pass Ko Kaeo Noi to Port Round Ko Mai Thon to Starboard Pass between Ko Kaeo Noi and Ko Kaeo Yai

Course 43 (Distance 15 Miles)

Start

Pass Ko Kaeo Noi to Port Round Ko Hi to Port Pass between Ko Kaeo Noi and Ko Kaeo Yai Round Mark 2 to Port - Finish



Phuket Tide Timetable - Ko Taphao Noi

DATE	HOU		F WAT	ERIN	мете	RS			สูงของน้ำทำนายเป็นเมตรเหนิอระดับน้ำลงต่ำที่สุด HEIGHTS OF WATER PREDICTED IN METERS ABOVE THE LOWEST LOW WATER															
	0	1	2	3	4	5	6	7	8	9	10	11	12	13	14	15	16	17	18	19	20	21	22	23
1	3.2	3.1	2.8	2.3	1.8	1.4	1.1	1.1	1.3	1.7	2.1	2.4	2.6	2.7	2.5	2.2	1.9	1.5	1.3	1.3	1.5	1.9	2.3	2.7
2	3.0	3.0	2.9	2.6	2.1	1.7	1.3	1.2	1.3	1.5	1.9	2.2	2.5	2.6	2.5	2.4	2.1	1.8	1.5	1.4	1.5	1.8	2.1	2.4
3	2.7	2.9	2.9	2.7	2.3	2.0	1.6	1.4	1.4	1.5	1.7	2.0	2.3	2.4	2.5	2.4	2.2	2.0	1.8	1.6	1.6	1.7	1.9	2.2
4	2.5	2.7	2.7	2.7	2.5	2.2	1.9	1.6	1.5	1.5	1.6	1.8	2.1	2.3	2.4	2.4	2.3	2.2	2.0	1.9	1.8	1.8	1.9	2.0
5 (2.2	2.4	2.5	2.6	2.5	2.3	2.1	1.9	1.7	1.6	1.6	1.7	1.9	2.0	2.2	2.3	2.4	2.3	2.2	2.1	2.0	1.9	1.9	1.9
6	2.0	2.2	2.3	2.4	2.4	2.4	2.3	2.1	1.9	1.8	1.7	1.6	1.7	1.8	2.0	2.2	2.3	2.4	2.4	2.4	2.2	2.1	2.0	1.9
7	1.9	1.9	2.0	2.2	2.3	2.4	2.4	2.3	2.2	2.0	1.8	1.7	1.6	1.6	1.8	2.0	2.2	2.4	2.5	2.6	2.5	2.4	2.2	2.0
8	1.8	1.7	1.8	1.9	2.1	2.3	2.4	2.4	2.4	2.2	2.0	1.8	1.6	1.5	1.5	1.7	2.0	2.3	2.5	2.7	2.7	2.6	2.4	2.1
9	1.8	1.6	1.5	1.6	1.8	2.0	2.3	2.5	2.5	2.5	2.2	1.9	1.7	1.4	1.4	1.5	1.7	2.0	2.4	2.7	2.9	2.9	2.7	2.4
10	2.0	1.6	1.4	1.3	1.5	1.8	2.1	2.4	2.6	2.6	2.5	22	1.8	1.5	1.3	1.3	1.4	1.8	2.2	2.6	2.9	3.0	3.0	2.7

Dates for your diary.....

Royal Langkawi International Regatta The Bay Regatta (Phuket, PhangNga, Krabi) Top of the Gulf Regatta (Pattaya) Samui Regatta (Ko Samui) The Yacht Sales Co. Regatta (Phuket) 15th - 20th January 2024 31st Jan - 4th February 2024 TBC 25th May - 1st June 2024 6th - 11th July 2024